



Saugeen Valley Conservation Authority

Programs and Services

Jennifer Stephens General Manager/Secretary-Treasurer

January 10th, 2023





What is a Watershed?



Water flows Downstream...

- A watershed is simply a catchment area.
- When rain falls, it either infiltrates, evaporates, or runs off.
- What happens on your property might affect your neighbours and vice-versa.



Natural Hazards Management







Non-Structural Approaches Keeping people away from water

- Regulation of development in floodplains
- Flood forecasting and warning
- Water infrastructure maintenance and inspection
- Emergency planning

Structural Approaches Keeping water away from people

- Dams to control flow of frazil ice and water
- Dykes to restrict flows to the proper channel
- Channel works to protect slopes from erosion

Regulation of Development



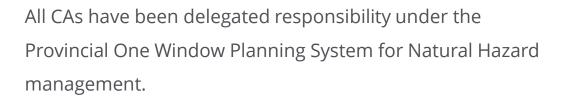
Plan Input and Review

Planning Act Applications Development Proposals and Inquiries

Regulation 169/06

Permits Enforcement Development, Proposals, and Inquiries

Provincially Delegated Responsibility



CAs have been delegated responsibilities from the MNRF to represent **provincial interests** regarding natural hazards encompassed by Section 3.1 of the Provincial Policy Statement (PPS).

These delegated responsibilities require SVCA to review and provide comments on municipal policy documents (Official Plans and comprehensive zoning by-laws) and development applications.

SVCA's purpose is to ensure municipal policy documents and development applications are consistent with the natural hazard policies of the PPS.



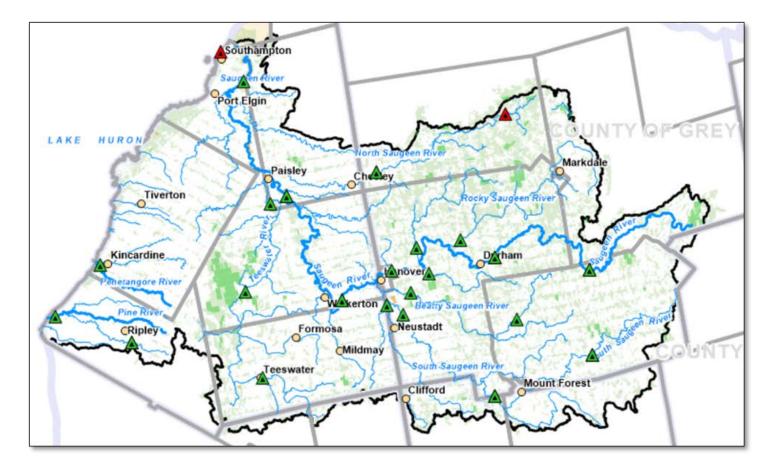


Hurricane Hazel, Toronto 1954

Flood Forecasting and Warning Program



- To relay routine information concerning watershed river conditions to selected agencies and municipal officials.
- 2. To provide rapid, advance warning and technical support to concerned officials and to citizens whose lives and properties may be endangered by floodwaters.



Flood Messages




Normal	Green	
Statement	Yellow	 Watershed Conditions Statements / Water Safety are issued when general watershed conditions suggest high runoff potential that could lead to flooding and to remind the public that rivers, streams, and ponds may be unsafe for recreational or other activities. High flows, unsafe banks, melting ice or other factors that may result in watercourses being too dangerous for recreational users or the general public.
Flood Watch	Orange	Flood Watch messages are issued when the potential for generalized flooding exists throughout the watershed or identified for specific municipalities.
Warning	Red	Flood Warning messages are issued when flooding is occuring or about to occur. It typically applies to a specific area of the watershed.



Land Conservation


- 153 different properties in 86 groupings
- 54 km of maintained recreational trails, 129 km in total
- Planning and design of maintenance or improvement projects related to Authority properties and structures



Drinking Water Source Protection

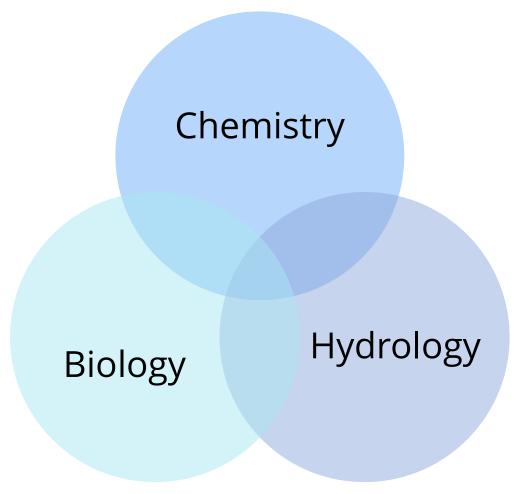
- Source protection is the first line of defense to protecting our drinking water
- Ensure communities are taking appropriate measures to protect municipal drinking water
- SVCA has a responsibility to help protect municipal sources of drinking water
- 153 Risk Management Plans are currently in place throughout the Source Protection Region
- 100% of significant drinking water threat policies have been implemented within the Source Protection Region





Water Quality Program





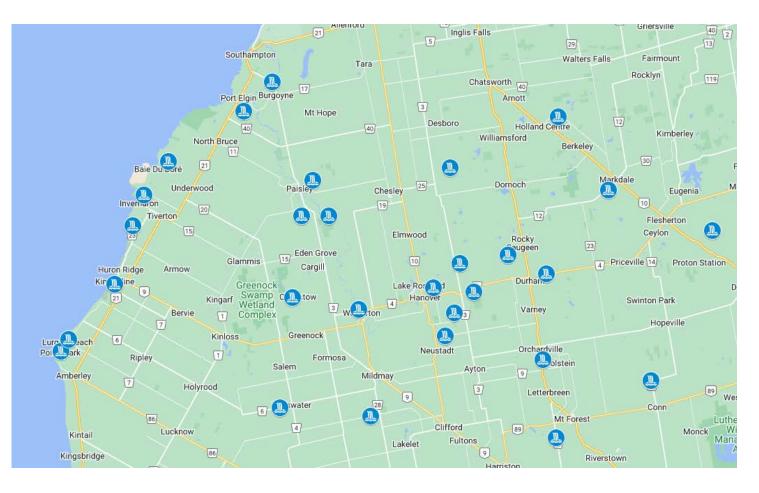
To establish baseline water quality data; To observe trends; and To assess the effectiveness of watershed programs.

Surface Water Monitoring

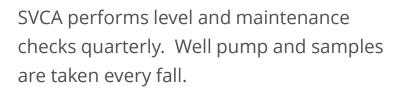


SVCA takes surface water samples at 29 different stations in an effort to understand the watershed.





Groundwater Monitoring



There are 23 aquifers accessed at 14 sites.





Solinst Levelogger



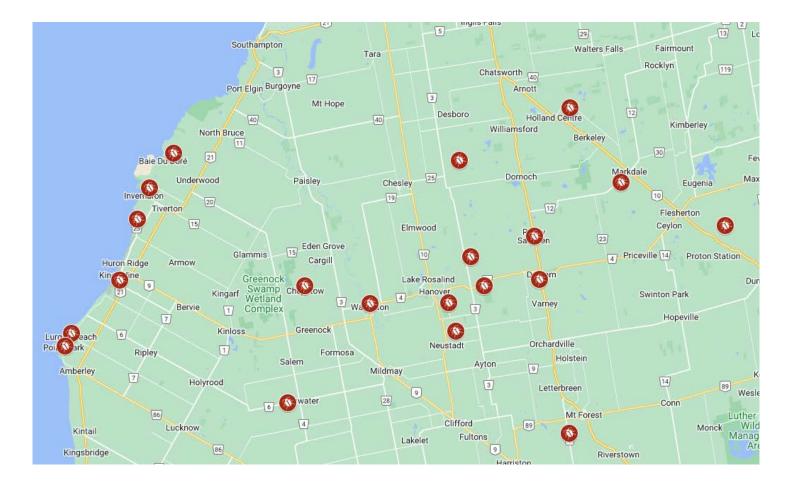


Biomonitoring




SVCA samples sediments for insect larvae. Different species have different pollution tolerances.







- Tree Planting Program (150,000 trees planted/annually)
- Managed Forest Tax Incentive Program applications for Authority properties and private landowners
- Tree Marking and Tendering Program
- Maintenance and improvement projects related to Authority forested properties (8,000ha)

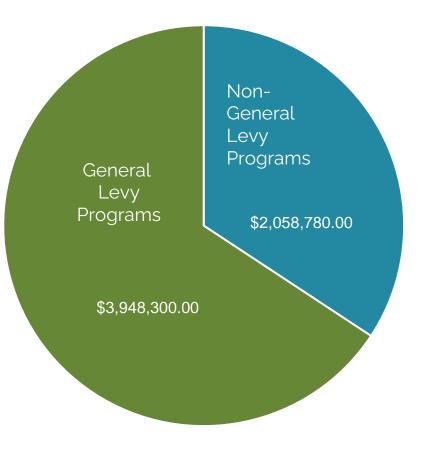


2023 Budget





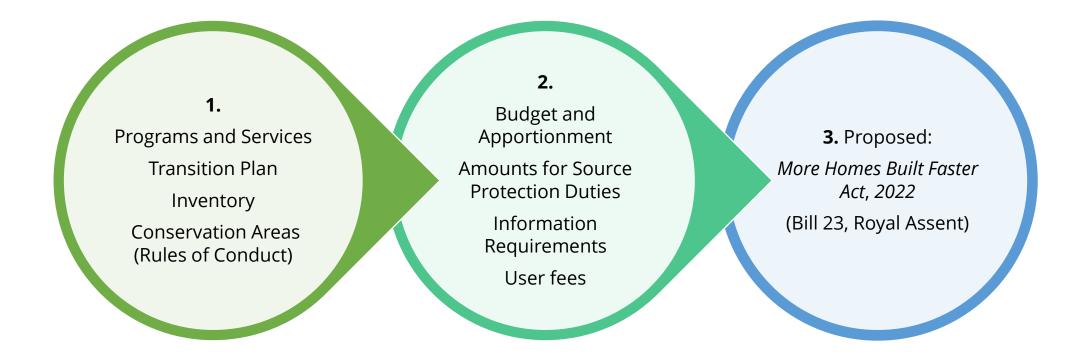
Township of Brockton: \$178,827



Total: \$6,007,080




Conservation Authorities Act Overview of Related Changes and Proposals from 2021 Onwards



Programs and Services





Category 1: Mandatory programs and services

Category 2: Programs and services a conservation authority does on behalf of municipalities

Category 3: Programs and services that a conservation authority determines are advisable to provide in its jurisdiction

Agreements between municipalities and conservation authorities for Category 2 and 3 Programs and Services must be in place by January 1, 2024.



Thank you!